



# NICTD West Lake Corridor Project Construction Update

### Week of 11.28.2023 & 12.5.2023

#### <u>Hammond</u>

- Closures
  - Russel Street (between Hohman Avenue and Lyman Avenue)
    - Russel Street is closed at West Lake Corridor
    - Follow posted detour.
  - State Street
    - Closure is currently active.
    - Willow Court is open.
  - o Fayette Street
    - Closure begins Thursday, November 30 and opens on Saturday Night, December 1.
- Utility Relocation, Sewer & Water
  - Utility Installation
    - Future Hammond Gateway Station
      - No impact to vehicular traffic
- Monon Trail Closure
  - Monon closed from 173<sup>rd</sup> Street to Little Calumet River & Waltham Street to Douglas Street.
    - Closed indefinitely until rail operation has been completed/pedestrian bridge is installed.
    - No connection to Lackawanna Trail.
- Rail Construction
  - Track work ongoing from 80/94 to Waltham.
    - No impact to vehicular. Equipment will cross intersections with roadway flagger.
  - o Track work from Future Hammond Station to Sheffield Ave
    - Closure is complete. Contractor working near Sheffield with no vehicular impact.
- Hanover Street will be permanently closed between Wabash and Sheffield Avenues.
- Dearborn at Gostlin Street will be closed permanently.
  - No impact to vehicular traffic.
- Substructure Work for Bridges, Elevated Structures, and Retaining Walls
  - Bridge over State Street

For additional project information please visit: www.nictdwestlake.com or www.fhp-rb.com

- Install waterproofing on bridge deck.
  - No impact to vehicular traffic.
- Bridge over Sibley Street
  - Install waterproofing on bridge deck.
    - No impact to vehicular traffic.
- Bridge over IHB Railroad (Between State Street and Willow Court)
  - Setting bridge structure beginning 11/15/23.
    - No impact to vehicular traffic.
- Bridge erection over CSX Railroad (near Sheffield & Hanover)
  - Install waterproofing on bridge deck.
    - No impact to vehicular traffic.
- Bridge over Hohman Avenue
  - Installing waterproofing 11/15/2023.
    - No impact to vehicular traffic.
- Bridge over Willow Court
  - Install waterproofing on bridge deck.
    - No impact to vehicular traffic.
- Bridge over Fayette Street
  - Bridge Erection beginning 11/30/2023 through 12/2/2023.
    - Follow posted detour.

#### Munster

- Closures
  - o Manor Avenue (Between Ridge Road and Broadmoor Avenue) Closure Active
    - See attached detour.
- Retaining Wall between 45<sup>th</sup> Street and Superior Ave
  - o Backfill of retaining wall. Installing geopiers.
  - o Trucking operations through the Town of Munster, minimal impact to vehicular traffic.
- Retaining Wall/Structure between Fisher Street and 45<sup>th</sup> Street
  - o Retaining Wall work continues.
  - o No impact to vehicular traffic.
- Monon Trail will be closed for the foreseeable future from Little Calumet River to Fisher Street
  - o Closure will last until rail operation is complete from Fisher-Ridge.
  - o Closure will last until retaining walls are complete from Ridge to Little Calumet.
- Structure work at the Little Calumet River.
  - Bridge Erection ongoing.
- Station Work
  - o Munster-Ridge station
    - Electrical work ongoing.
    - Landscaping work ongoing.
- Munster-Dyer East Parking Lot

For additional project information please visit: www.nictdwestlake.com or www.fhp-rb.com

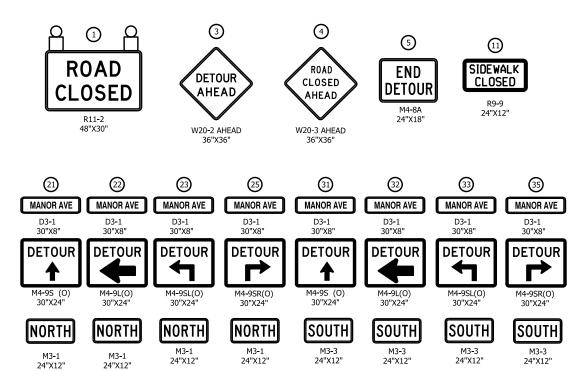
- o Pump Station Construction
  - Concrete work ongoing

## <u>Dyer</u>

- Munster-Dyer West Parking Lot
  - o Continue excavation, grading and drainage at West lot and pond.
    - No impact to vehicular traffic.

For additional project information please visit: www.nictdwestlake.com or www.fhp-rb.com







SIGN DESIGNATIONS ARE PER IMUTCD.

SIGN LOCATIONS ARE APPROXIMATE. SEE BU G-C01 DWG. NO. G-CI01-GEDT-806 FOR SIGN PLACEMENT.

SEE BU G-C01 DWG. NO. G-CI01-GEDT-824A FOR SIGN POST DETAILS.

SEE BU G-C01 DWG. NO. G-CI01-GEDT-807 AND G-CI01-GEDT-808 FOR TYPE III BARRICADE SIGN PLACEMENT.

5. THIS DETOUR WILL BE USED FOR MANOR AVE RECONSTRUCTION.

LEGEND

TYPE III BARRICADE

DETOUR ROUTE

DIRECTION OF TRAFFIC

WORK SPACE

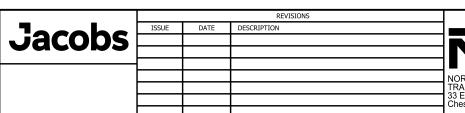
ORANGE

TYPE B LIGHT

**FINAL RFC PLANS** 

S-RD07-MTPL-02









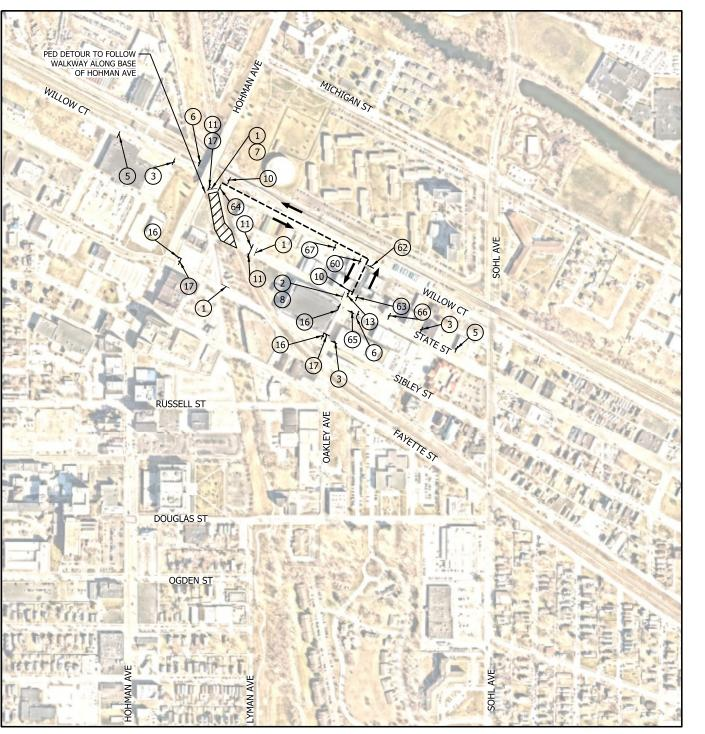


S. TALLAND	BU:	S-RD07
	DESIGNED:	S.TALLAMF
PE10809037	DRAWN:	P.STEPANO
STATE OF &	CHECKED:	J.SPAIN
STATE OF ANDIANA STONAL ENGINE		
NOIAN AND SONAL ENGINEERS	SCALE:	1"=300'
104 (0000		

MAINTENANCE OF TRAFFIC DETOUR PLAN - MANOR AVENUE

FOR CONSTRUCTION

8 **OF** 66













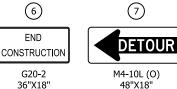
36"X36"


12



36"X36"







M4-10L (O) 48"X18"

M4-10R (O) 48"X18"

END **DETOUR** M4-8A (O) 24"X18"

61

DETOUR

1

10

SIDEWALI CLOSEC R9-9 24"X12"

(11)

R9-10 24"X12"

63)

**DETOUR** 

R9-11 24"X18"

64)

**DETOUR** 

M4-9S (O)

30"X24"

13)

R9-11AL R9-11AR 24"X12" 24"X12"

65)

**DETOUR** 

M4-9SL(O)

30"X24"

14)



17) OND X

67

DETOUR

M4-9AR (O) 30"X24<sup>"</sup>

60)

M4-9R (O)

30"X24"

D3-1

24"X8"

EAST

M3-2 24"X12"

24"X30"



M4-9S (O) 30"X24" STATE ST STATE ST

D3-1 24"X8" WEST

M3-4 24"X12"

NOTES

**DETOUR** M4-9L (O) 30"X24"

STATE ST

D3-1

24"X8"

WEST

M3-4

24"X12"

62

M4-9R (O) 30"X24" STATE ST D3-1 24"X8"

WEST M3-4

M3-2 24"X12" 24"X12"

STATE ST STATE ST D3-1 D3-1 24"X8" 24"X8" EAST

WEST M3-4 24"X12"

DETOUR M4-9SR(O)

66)

M4-9SR(O) 30"X24" 30"X24" STATE ST STATE ST

D3-1 24"X8" WEST

D3-1 24"X8" EAST

M3-2 24"X12"

SIGN DESIGNATIONS ARE PER IMUTCD.

SIGN LOCATIONS ARE APPROXIMATE. SEE BU G-C01 DWG, NO. G-CI01-GEDT-828 FOR SIGN PLACEMENT.

SEE BU G-C01 DWG. NO. G-C101-GFDT-820, G-C101-GFDT-821 AND -CI01-GFDT-822 FOR SIGN POST DETAILS.

SEE BU G-C01 DWG, NO, G-C101-GFDT-807 AND G-C101-GFDT-808 FOR

THE CONTRACTOR SHALL MAINTAIN FREE PASSAGE OF PEDESTRIANS ON ONE SIDE OF STATE STREET WHEN PRACTICABLE.

TRAFFIC SIGNALS AT STATE ST AND WILLOW CT TO BE BAGGED DURING CLOSURE OF STATE ST.

LEGEND

M3-4

24"X12"

TYPE III BARRICADE

SIGN

DETOUR ROUTE

DIRECTION OF TRAFFIC

WORK SPACE

**ORANGE** 


TYPE B LIGHT


F.H. PASCHEN **RAGNAR BENSON** JOINT VENTURE

DATE DESCRIPTION **Jacobs** 









			ᆫ
	BU:	N-CI01	
	DESIGNED:	A. SIPKOVSKY	
	DRAWN:	S. KOZLOWSKI	
-	CHECKED:	A. SIPKOVSKY	
	SCALE:	1"=300'	-

MAINTENANCE OF TRAFFIC DETOUR PLAN - STATE STREET

FOR CONSTRUCTION

**FINAL RFC PLANS** 

15 **OF** 78

N-CI01-MTPL-05